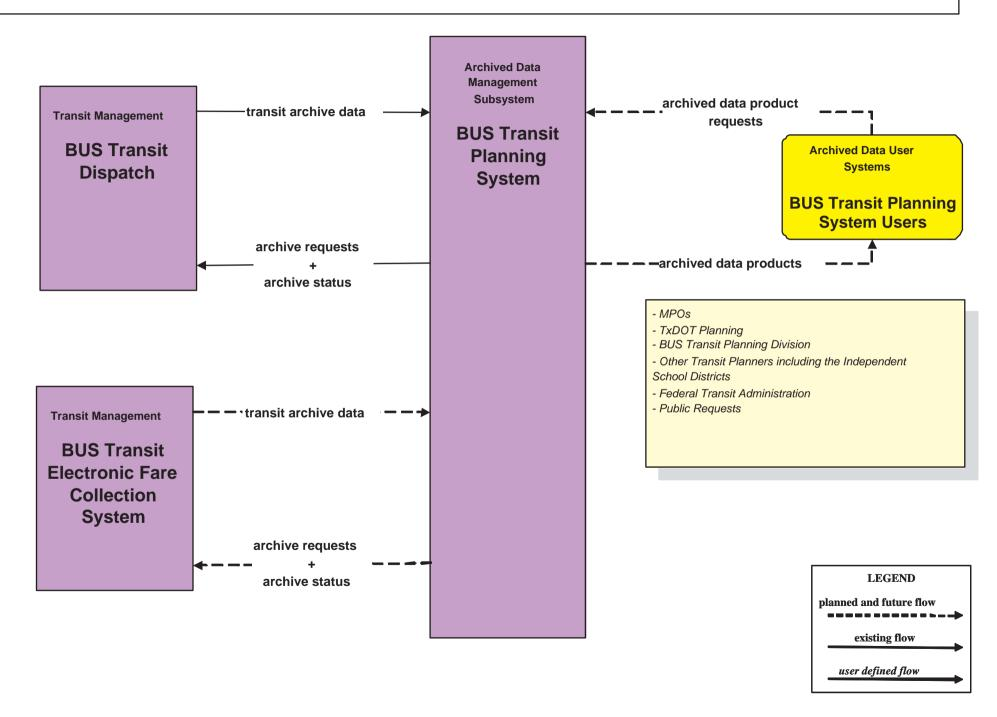
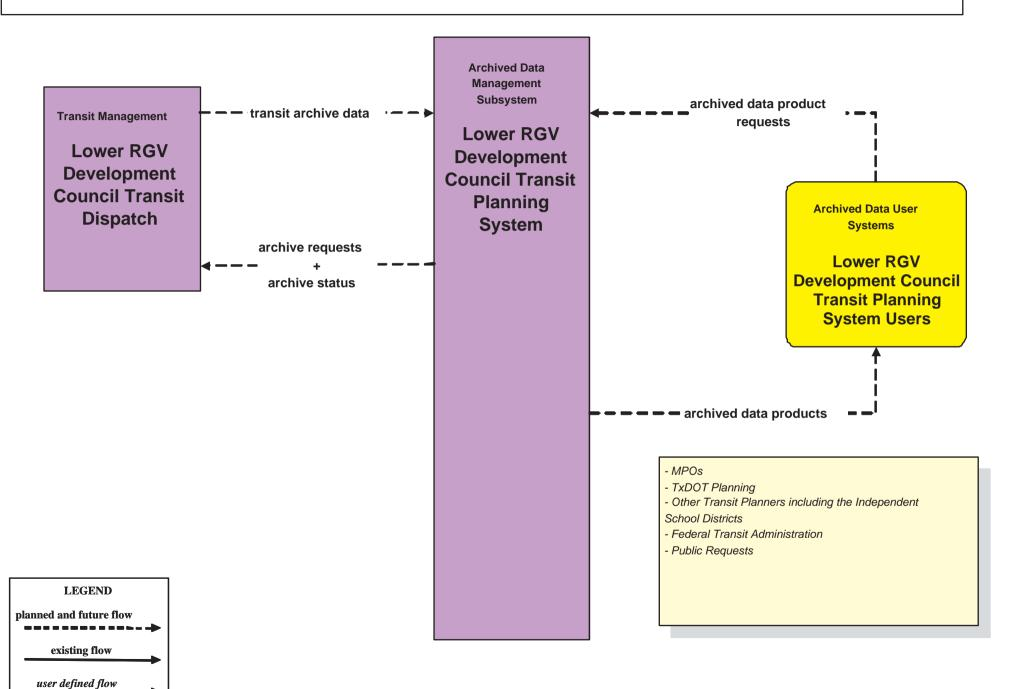
# Lower RGV Regional ITS Architecture Customized Market Package Diagrams Archived Data (AD)

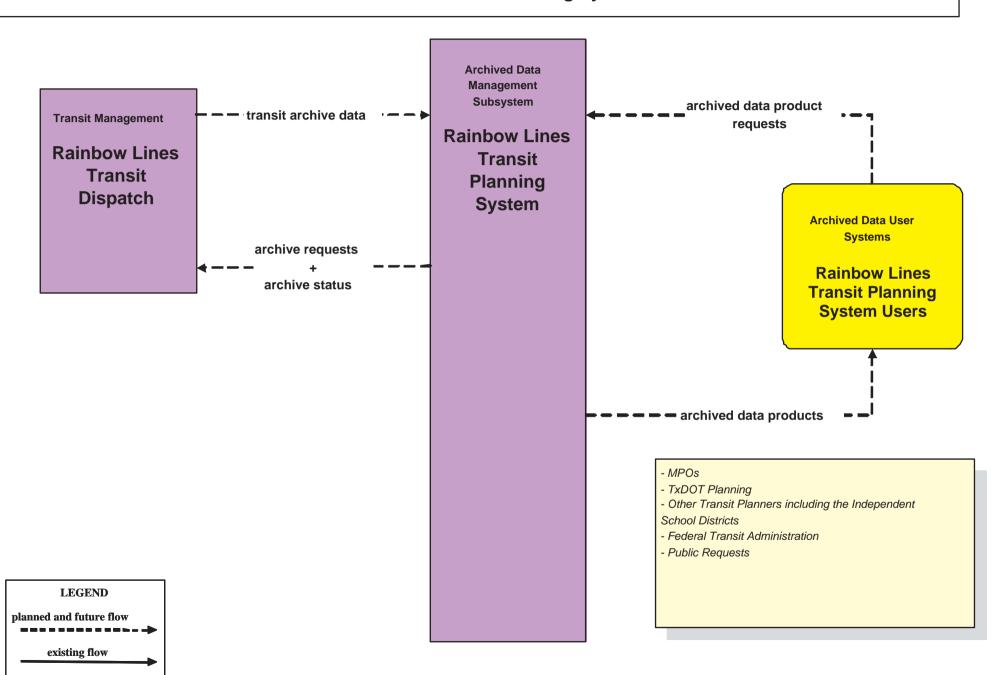
## AD1 - ITS Data Mart BUS Transit Planning System



#### AD1 - ITS Data Mart Lower RGV Transit Planning System

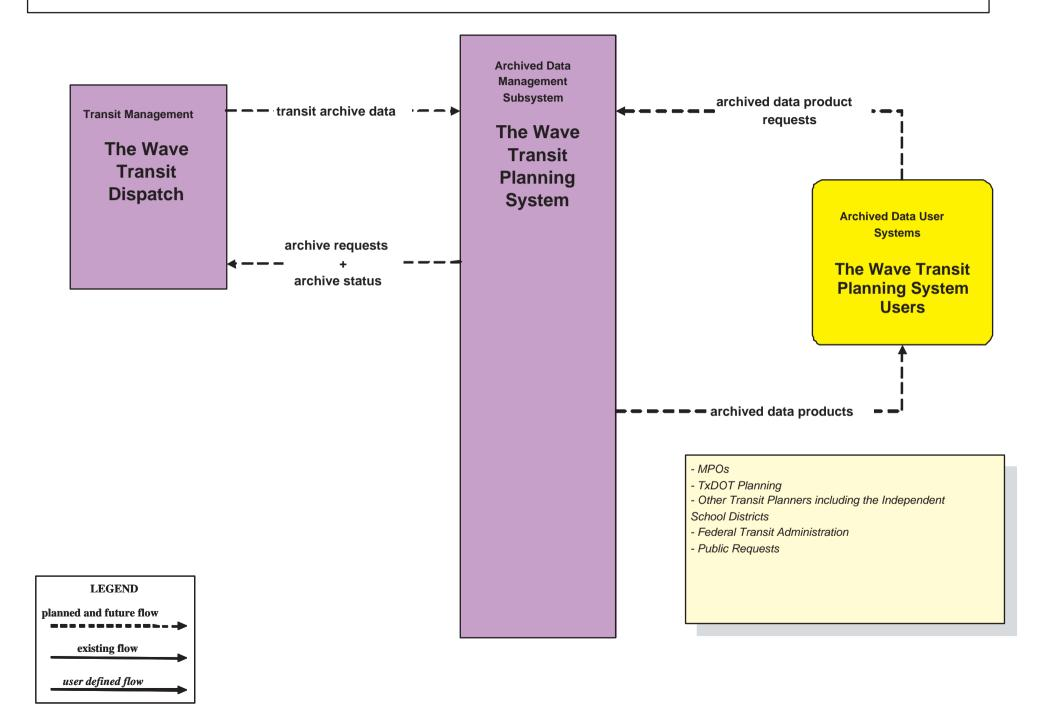


### AD1 - ITS Data Mart Rainbow Lines Transit Planning System

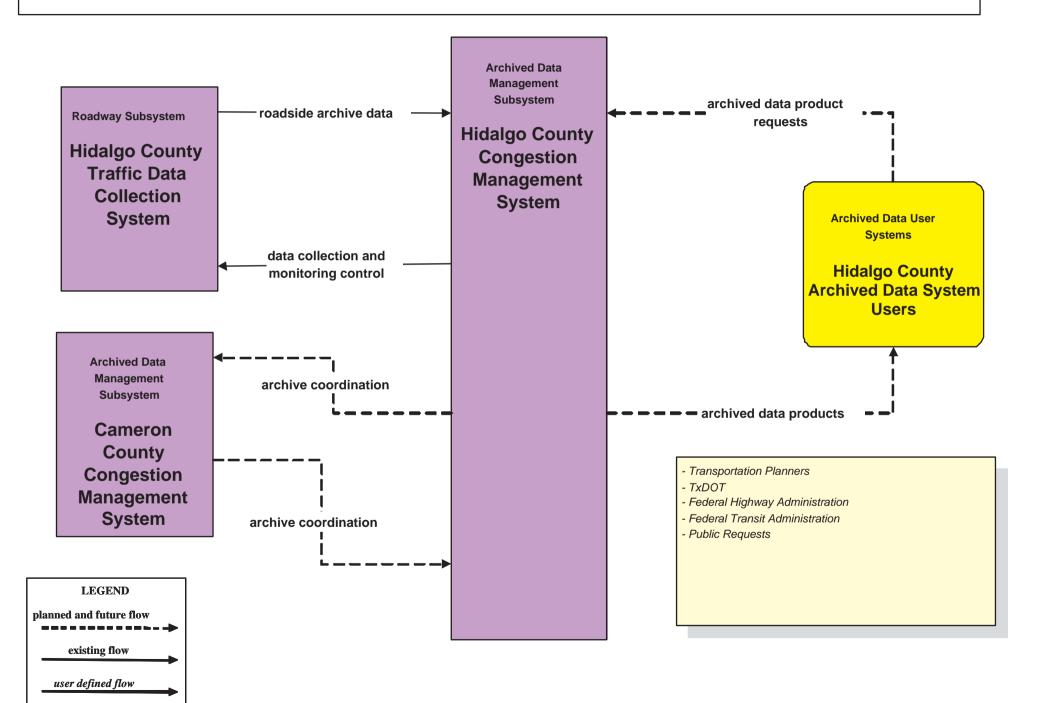


user defined flow

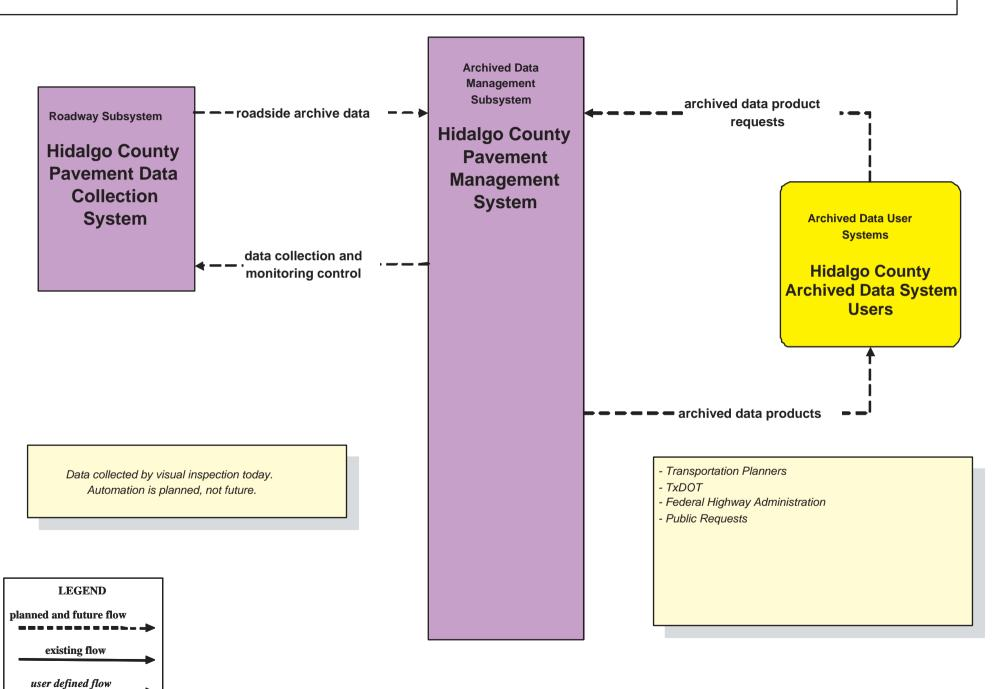
### AD1 - ITS Data Mart The Wave Transit Planning System



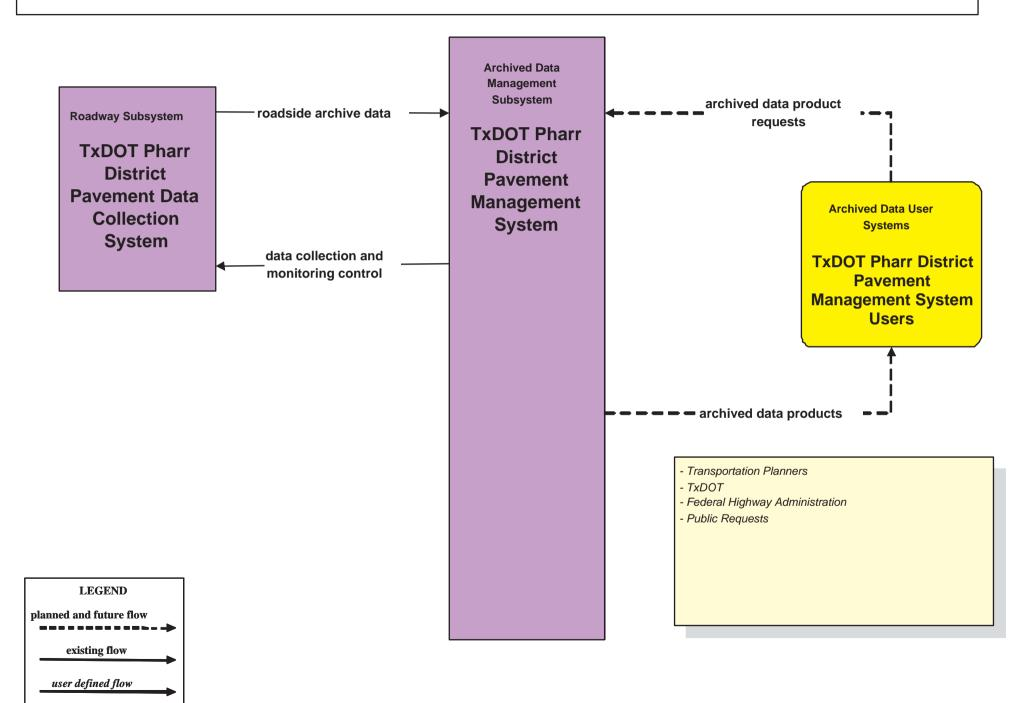
### AD1 - ITS Data Mart Hidalgo County Congestion Management System



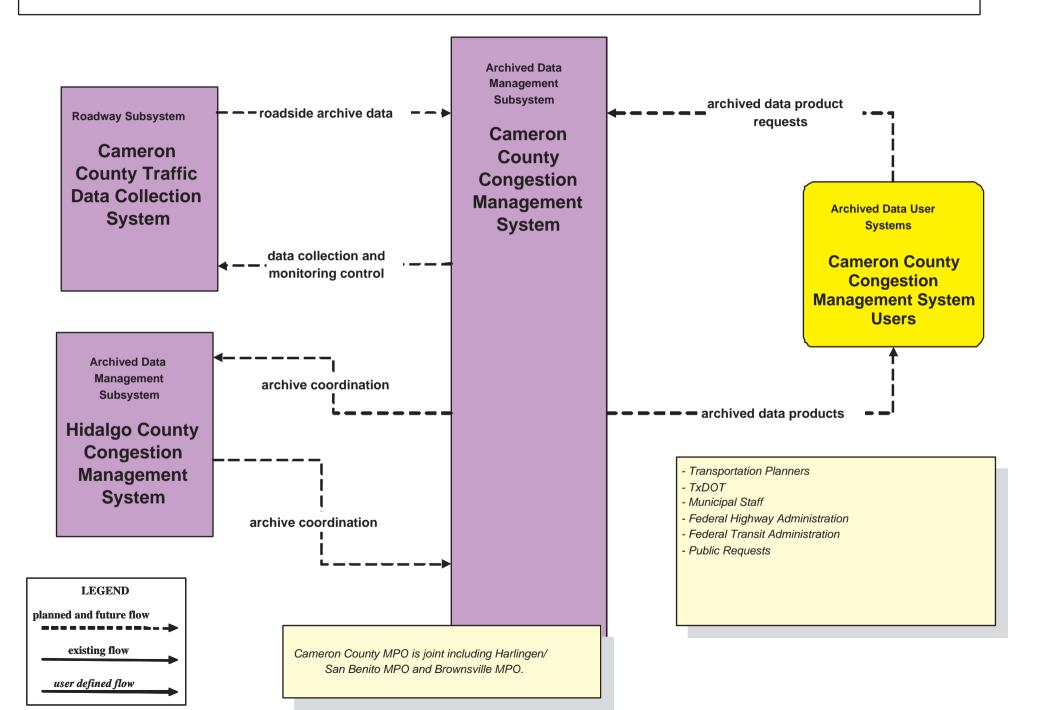
## AD1 - ITS Data Mart Hidalgo County Pavement Management System



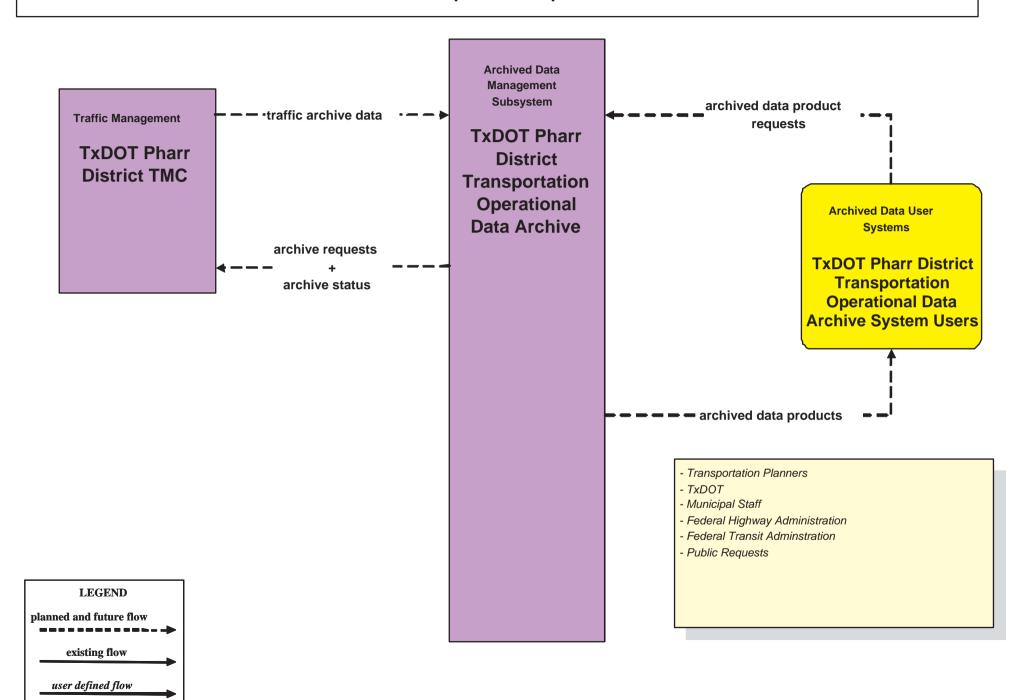
# AD1 - ITS Data Mart TxDOT Pharr District Pavement Management System



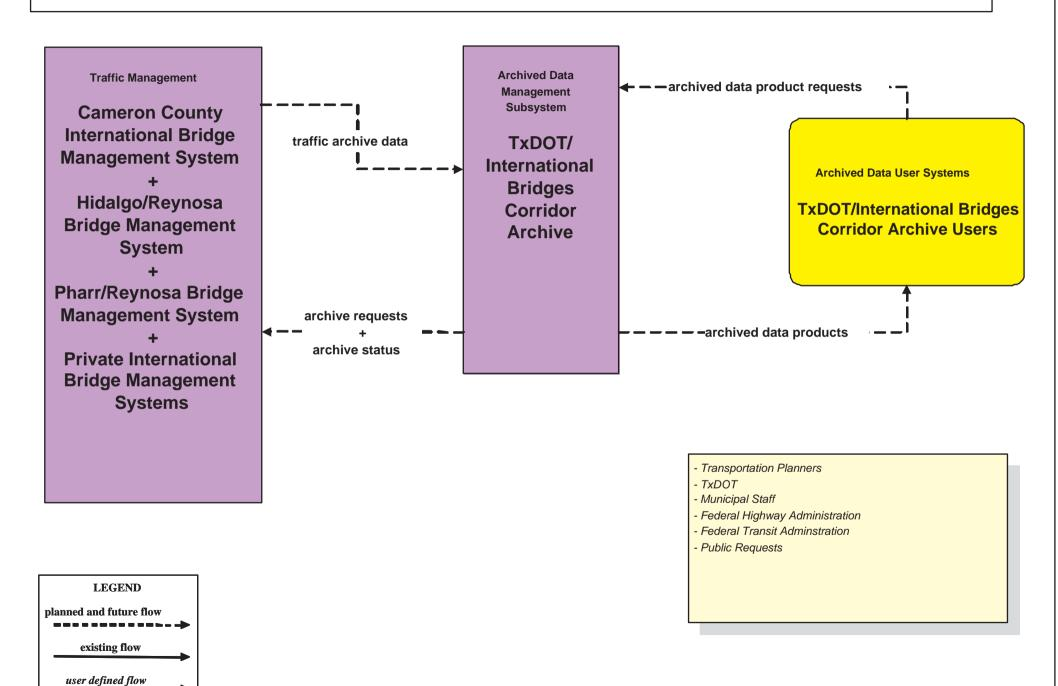
# AD1 - ITS Data Mart Cameron County Congestion Management System



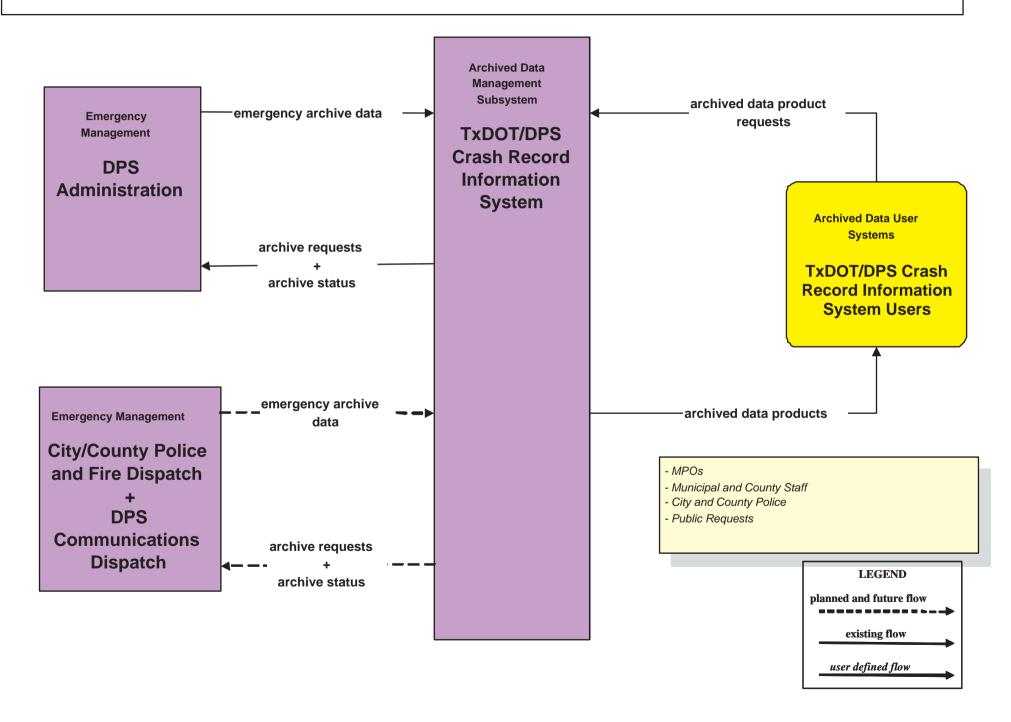
# AD1 - ITS Data Mart TxDOT Pharr District Transportation Operational Data Archive



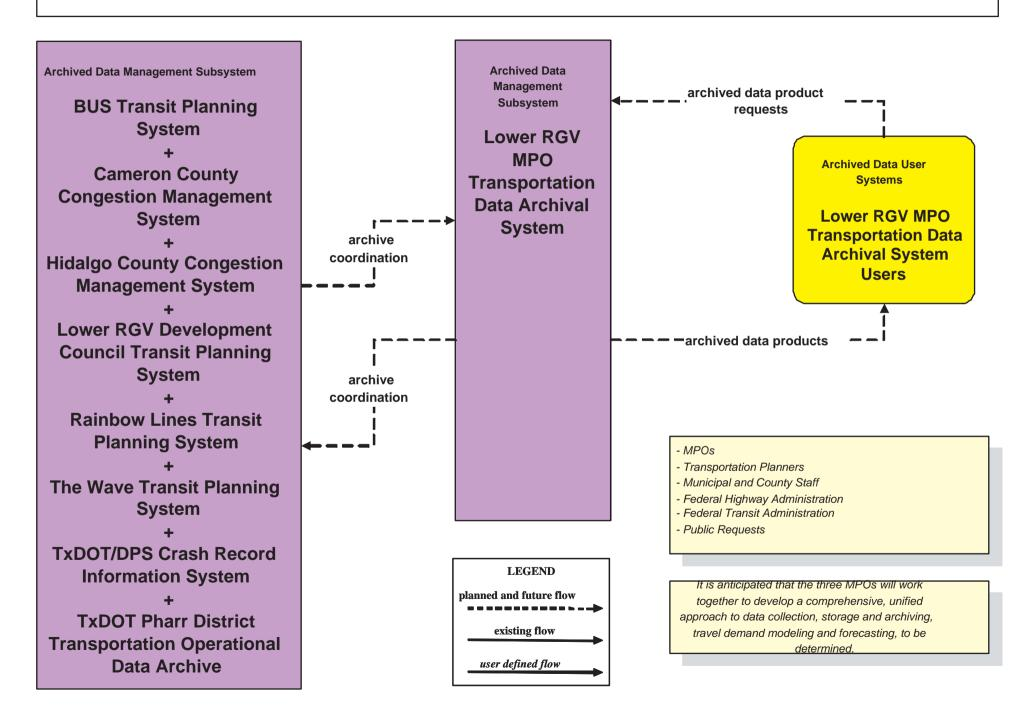
## AD1 - ITS Data Mart TxDOT/International Bridges Corridor System



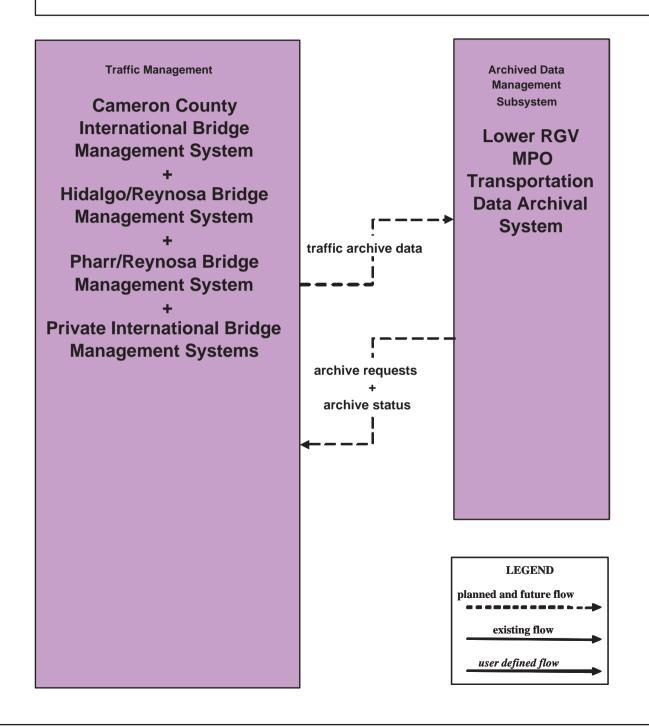
# AD1 - ITS Data Mart TxDOT/DPS Pharr District Transportation Operational Data Archive



## AD3 - Virtual Archive Lower RGV MPOs Transportation Data Archival System



### AD3 - Virtual Archive Lower RGV MPOs Transportation Data Archival System



Example Axel data, and CVO Bridge Crossing Counts.